



PERIYAR MANIAMMAI INSTITUTE OF SCIENCE & TECHNOLOGY (Deemed 1s to University) Established Univer Sec. 3 of USC Act, USSI: NAAC Accredited

think . innovate . transform

# GEO TAGGED PHOTOS OF THE DISABLED-FRIENDLY, BARRIER FREE ENVIRONMENT



## **Technology Block I - Ramp**

#### Vallam, Tamil Nadu, India

Thanjavur, Vallam, 613403, Tamil Nadu, India Lat 10.730665, Long 79.068847 01/10/2025 12:11 PM GMT+05:30 Note : Captured by GPS Map Camera

GPS Map Camera

# Technology Block - I Ramp (Backside)




# **PKC Block - Ramp**



### **Architecture Block Ramp**



# **Technology Block - II Ramp**




#### Vallam, Tamil Nadu, India

Larvake Mt in

Thanjavur, Vallam, 613403, Tamil Nadu, India Lat 10.730730, Long 79.068697 01/10/2025 12:11 PM GMT+05:30 Note : Captured by GPS Map Camera




# **Technology Block - I Lift**



# Lift at PKC Block

PERIVAR MANIAMMAI ITTUTE OF SCIENCE & TECHN ANTI RACCING CELL Jarr no to kaccing unter nayoring lagging may be rough purch visiter pandanian



Vallam, Tamil Nadu, India P3jc+v8v, Vallam, Tamil Nadu 613403, India Lat 10.732377° Long 79.070936° 09/01/25 01:20 PM GMT +05:30


0

9

MOR CITIZENS AND DE

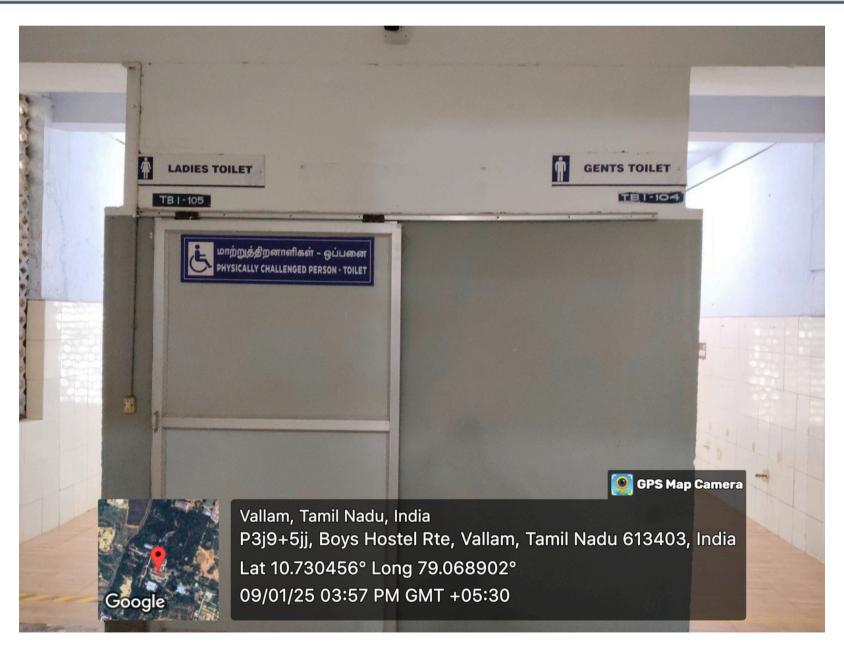
GPS Map Camera

# **Lift at Education Block**



# DISABLED-FRIENDLY WASHROOMS

# **Disabled-friendly Washrooms at TB | block**



# **Disabled-friendly Washrooms at Architecture block**



# DISPLAY BOARDS/ SIGN POSTS





MULTIPURPOSE INDOOR STADIUM (PERIYAR KNOWLEDGE CENTRE (PKC) PERIYAR KNOWLEDGE CENTRE EXTENSION (PKC EXTN) EINSTEIN HALL HERBARIUM ANNAI NAGAMMAIYAR HOSTEL


**VITTOBAI HOSTEL** 

SWARNA RENGANATHAN HOSTEL

GPS Map Camera

#### Vallam, Tamil Nadu, India

Thanjavur, Vallam, 613403, Tamil Nadu, India Lat 10.732351, Long 79.070440 01/10/2025 11:46 AM GMT+05:30 Note : Captured by GPS Map Camera



விரிவா<del>க்க க</del>ட்டிடம் PKC EXTENSION BLOCK



9

GPS Map Camera

Thanjavur, Vallam, 613403, Tamil Nadu, India Lat 10.732748, Long 79.071199 01/10/2025 11:43 AM GMT+05:30 Note : Captured by GPS Map Camera

IT BOOLUIT FOOD BOOLUIT

## Vallam, TN, India

Thanjavur, Vallam, 613403, TN, India Lat 10.729669, Long 79.069261 10/16/2024 12:48 PM GMT+05:30 Note : Captured by GPS Map Camera

GPS Map Camera

GPS Map Camera

கோரா குடில் GORA COTTAGE

#### Vallam,TN,India

Thanjavur, Vallam, 613403, TN, India Lat 10.730894, Long 79.069876 10/16/2024 12:45 PM GMT+05:30 Note : Captured by GPS Map Camera

# Hudinichai Ayribia

GPS Map Camera

#### Vallam, TN, India

Thanjavur, Vallam, 613403, TN, India Lat 10.733232, Long 79.070812 10/16/2024 12:33 PM GMT+05:30 Note : Captured by GPS Map Camera